

Regional Boundary

Minimum Flow Catchment

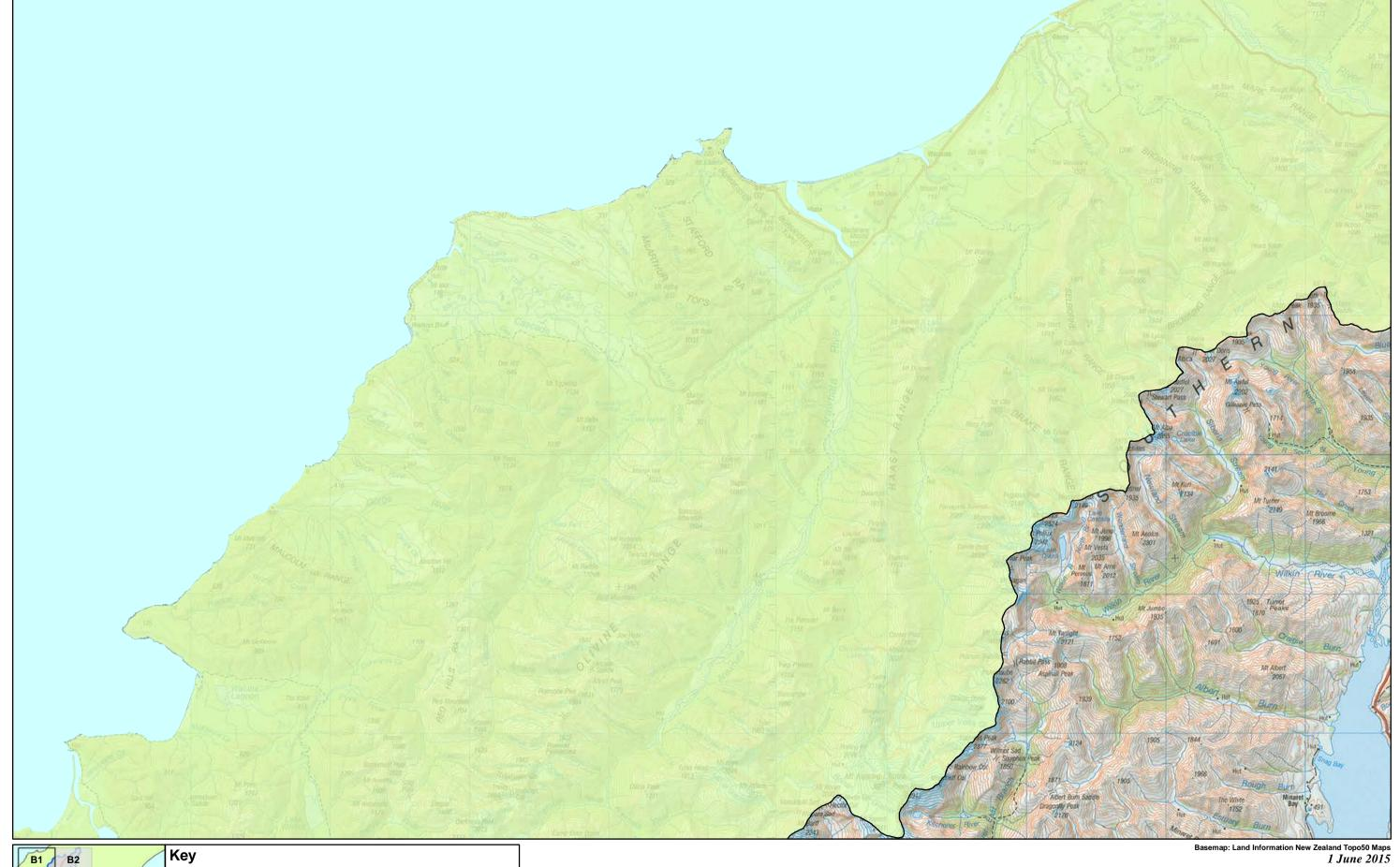
20 10 0 20 40

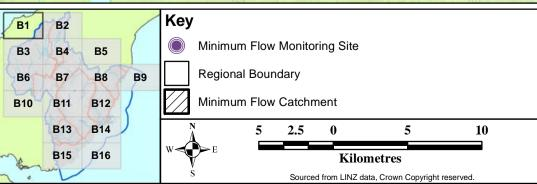
Kilometres

Sourced from LINZ data, Crown Copyright reserved.

Map B - Index Minimum Flow Catchments and Monitoring Sites

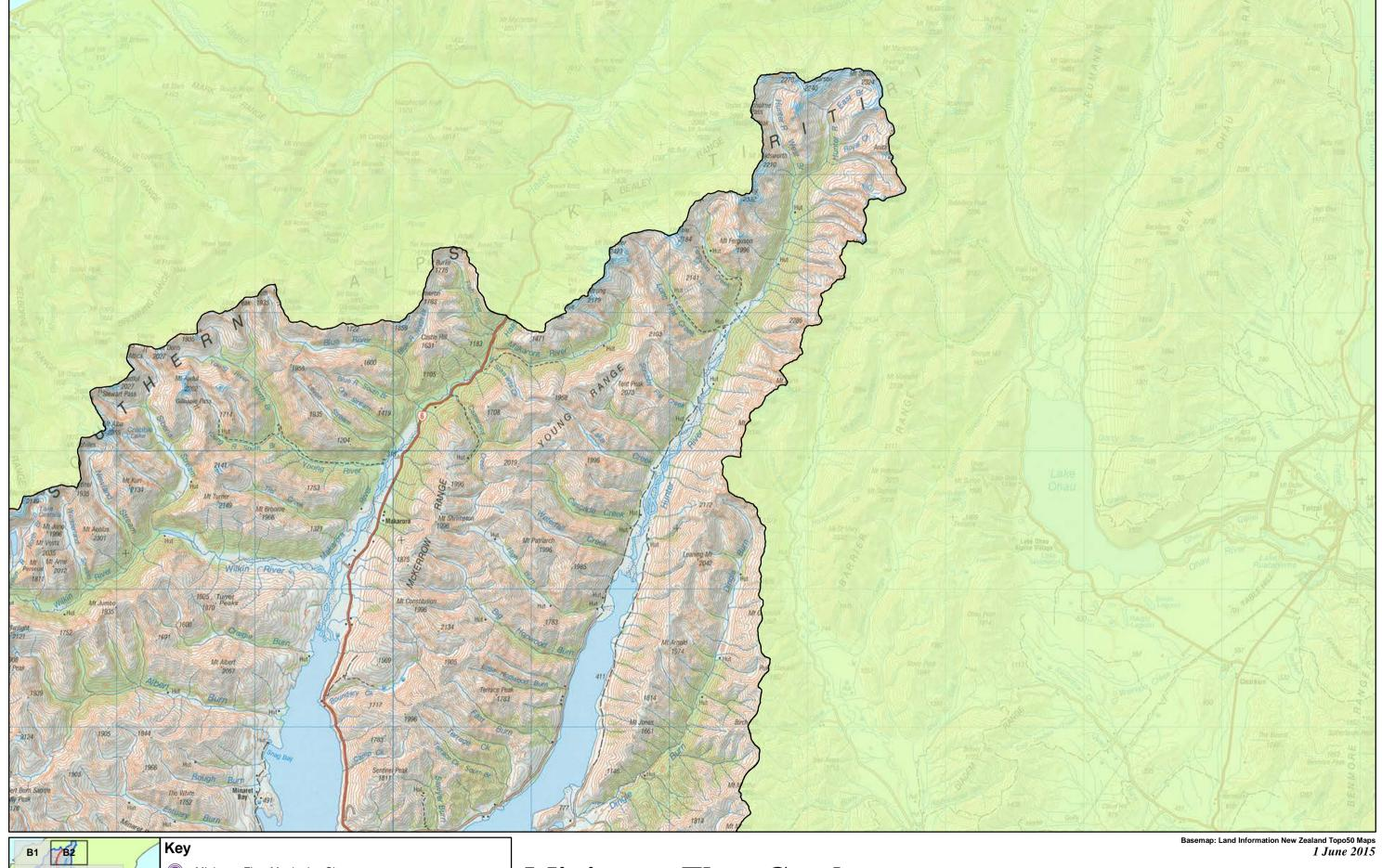






Minimum Flow Catchments and Monitoring Sites Map B1





B1 B2 Key

Minimum Flow Monitoring Site

Regional Boundary

Minimum Flow Catchment

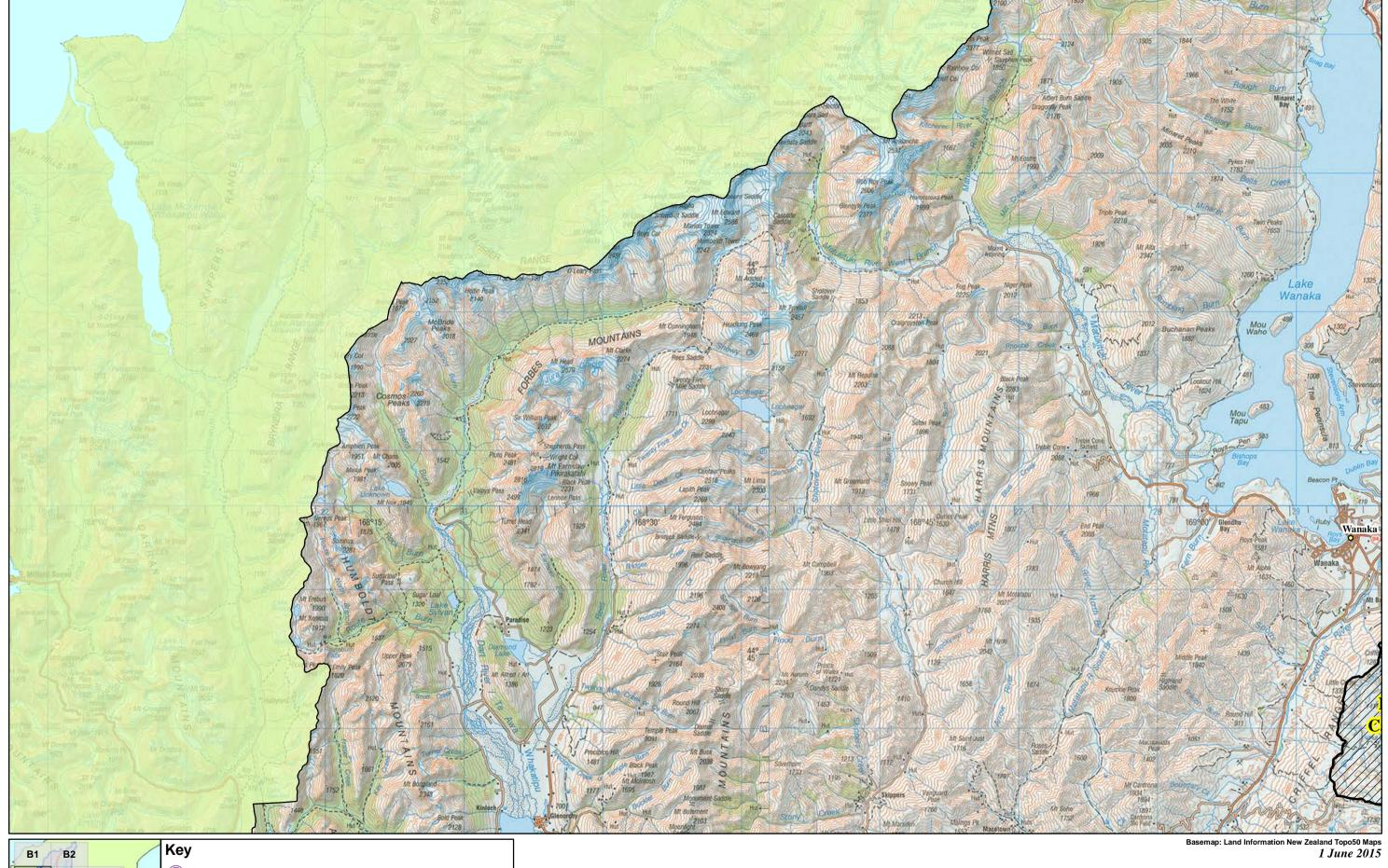
S 2.5 0 5 10

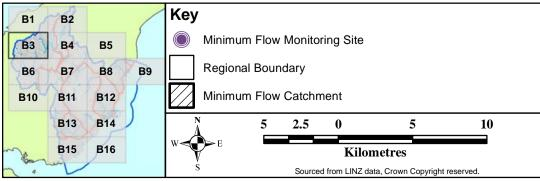
W E Kilometres

Sourced from LINZ data, Crown Copyright reserved.

Minimum Flow Catchments and Monitoring Sites Map B2

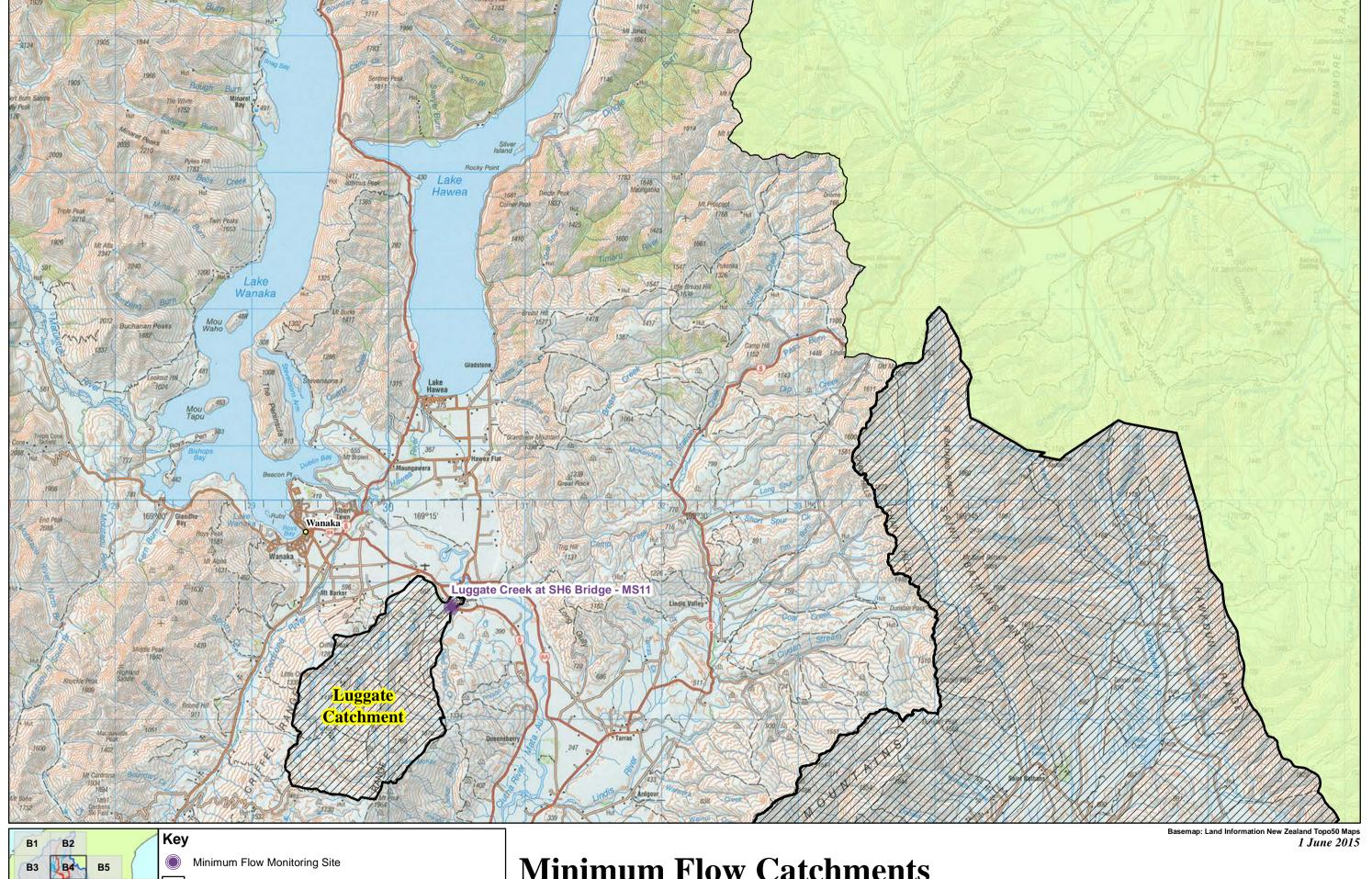






Minimum Flow Catchments and Monitoring Sites Map B3





Min and Maj

Regional Boundary

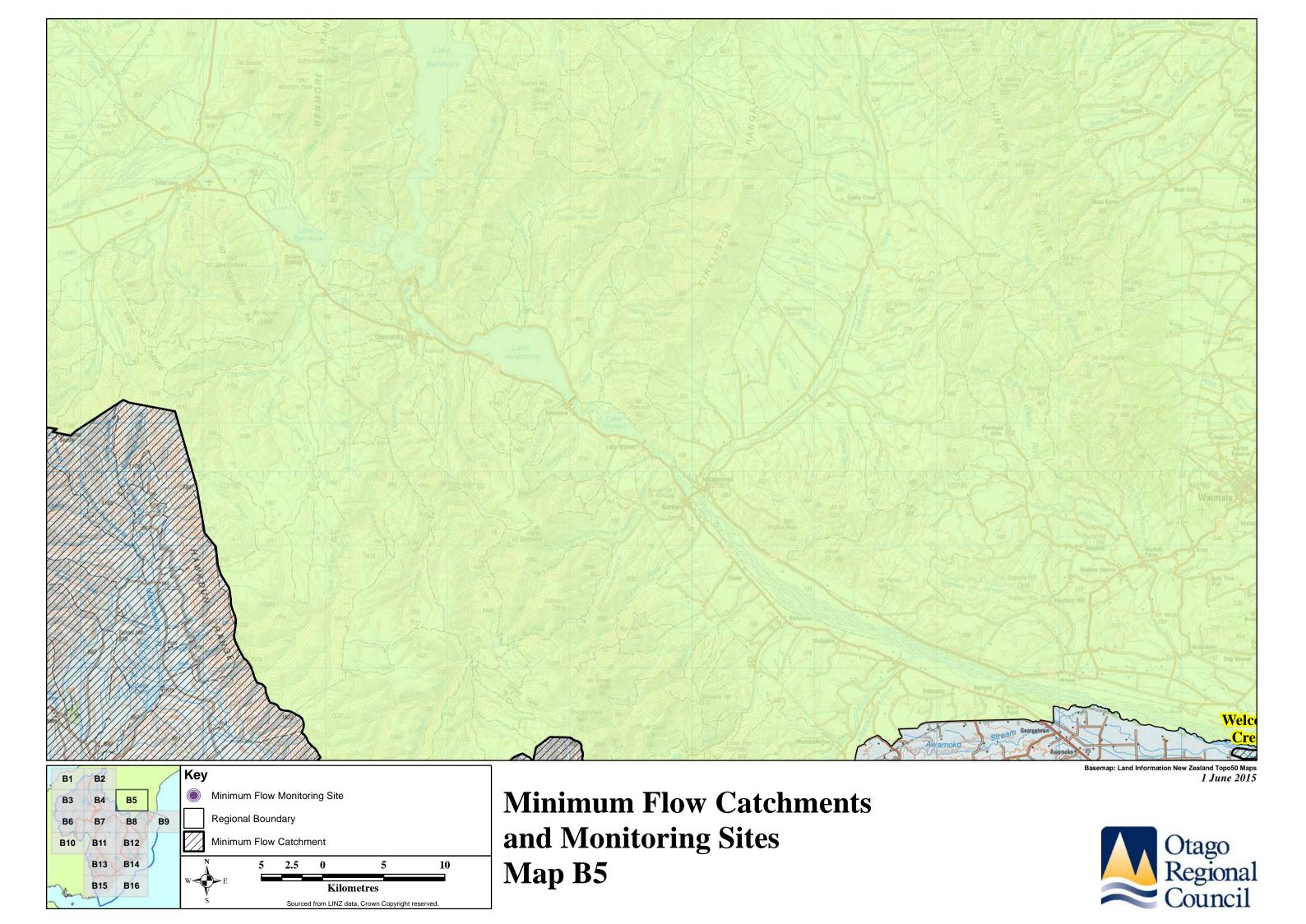
B11

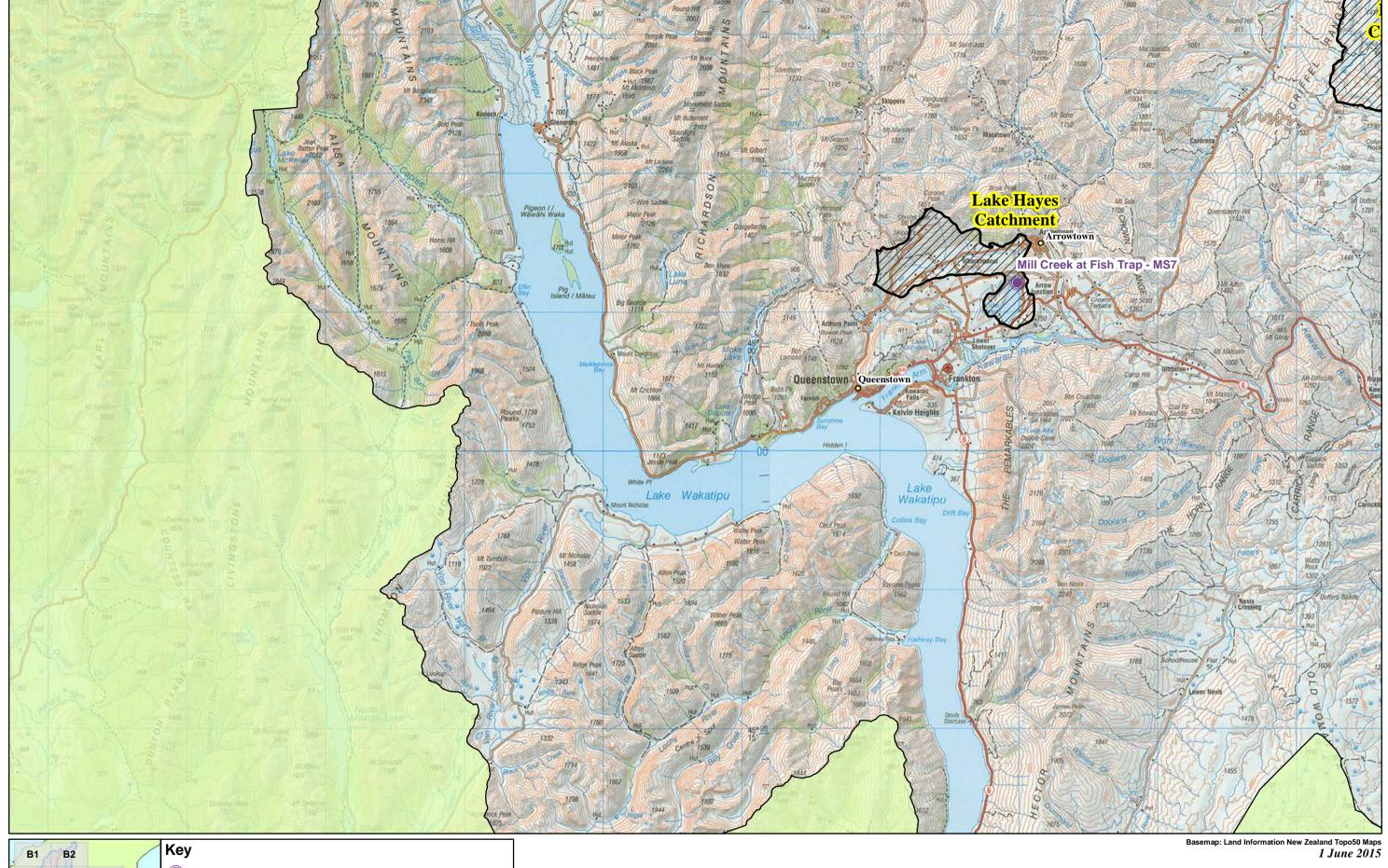
B13 B14

Minimum Flow Catchment

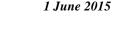
Kilometres
Sourced from LINZ data, Crown Copyright reserved



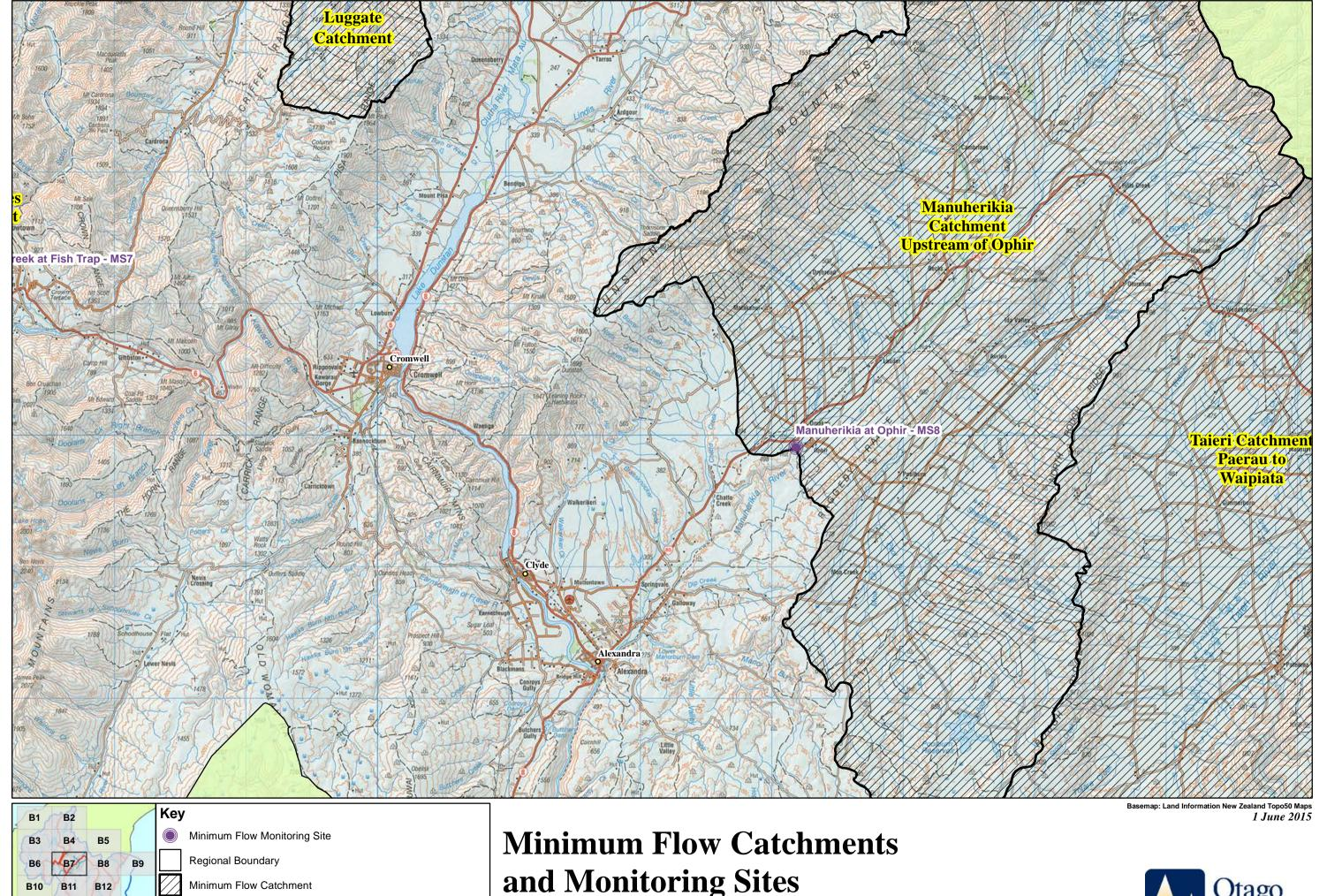




Minimum Flow Monitoring Site Regional Boundary Minimum Flow Catchment B11 B12 B13 B14 Kilometres Sourced from LINZ data, Crown Copyright reserved







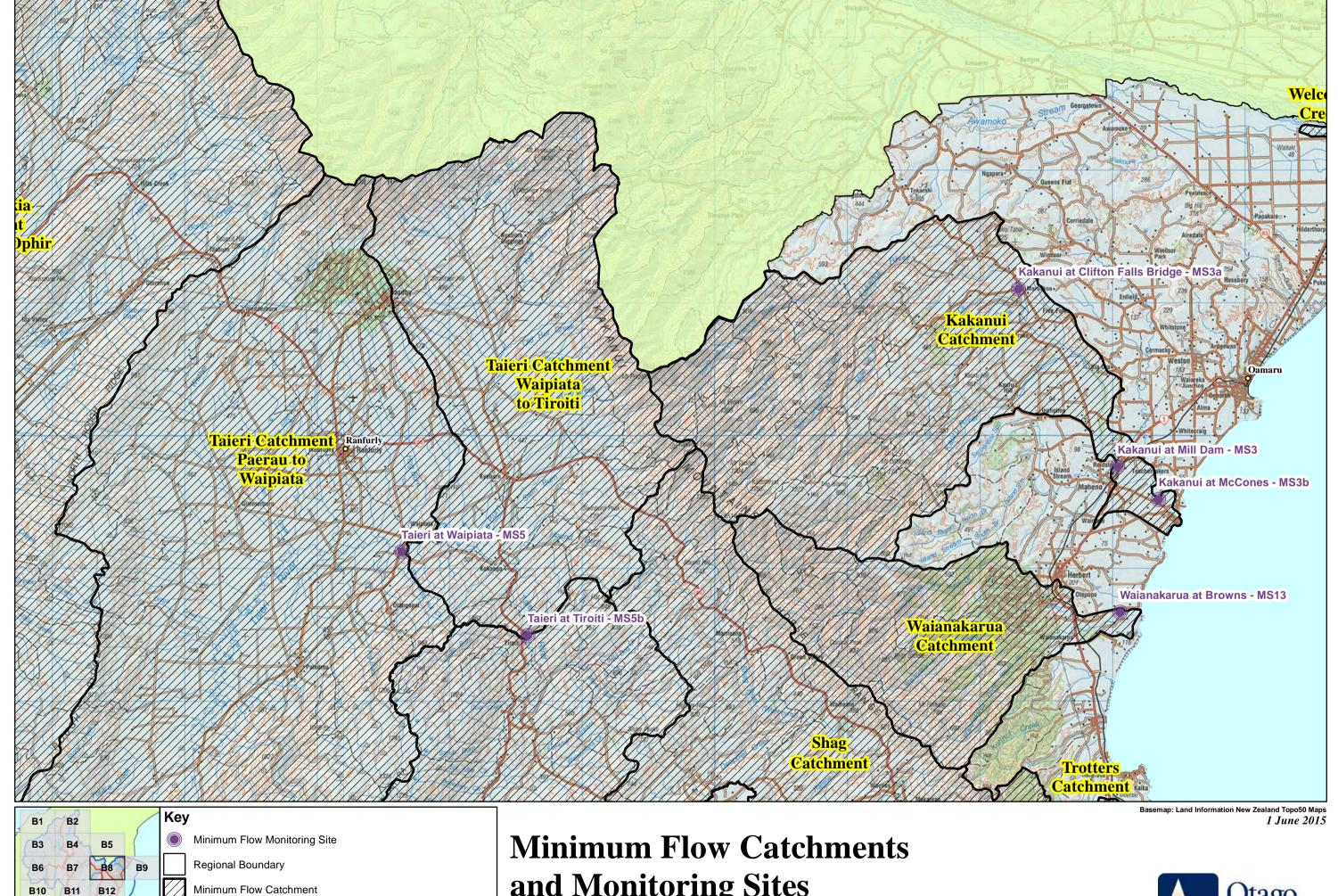
and Monitoring Sites Map B7

B13 B14

B15 B16

Kilometres Sourced from LINZ data, Crown Copyright reserved

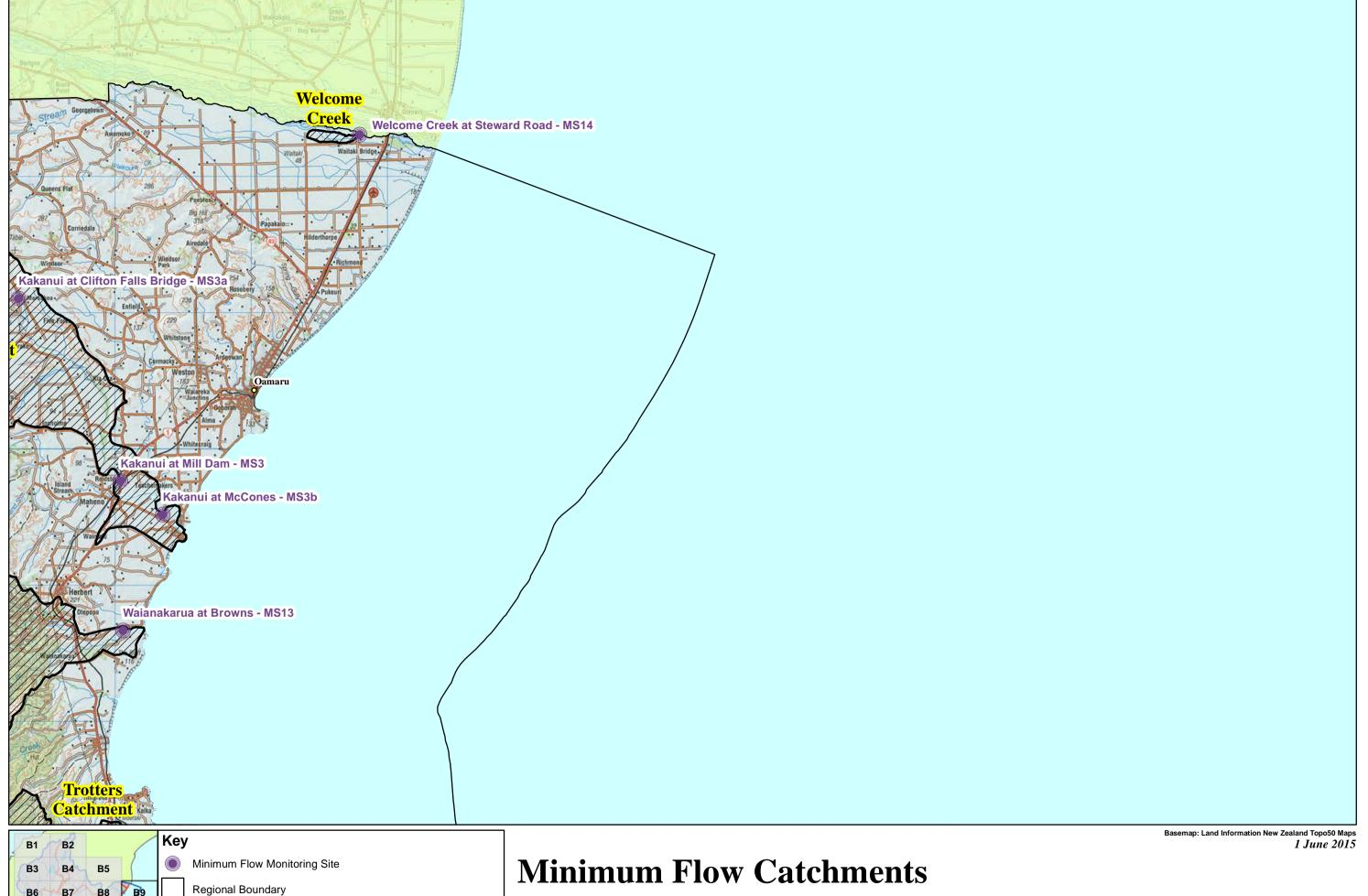




and Monitoring Sites Map B8

B15 B16

Kilometres Sourced from LINZ data, Crown Copyright reserved.



Minimum Flow Catchment

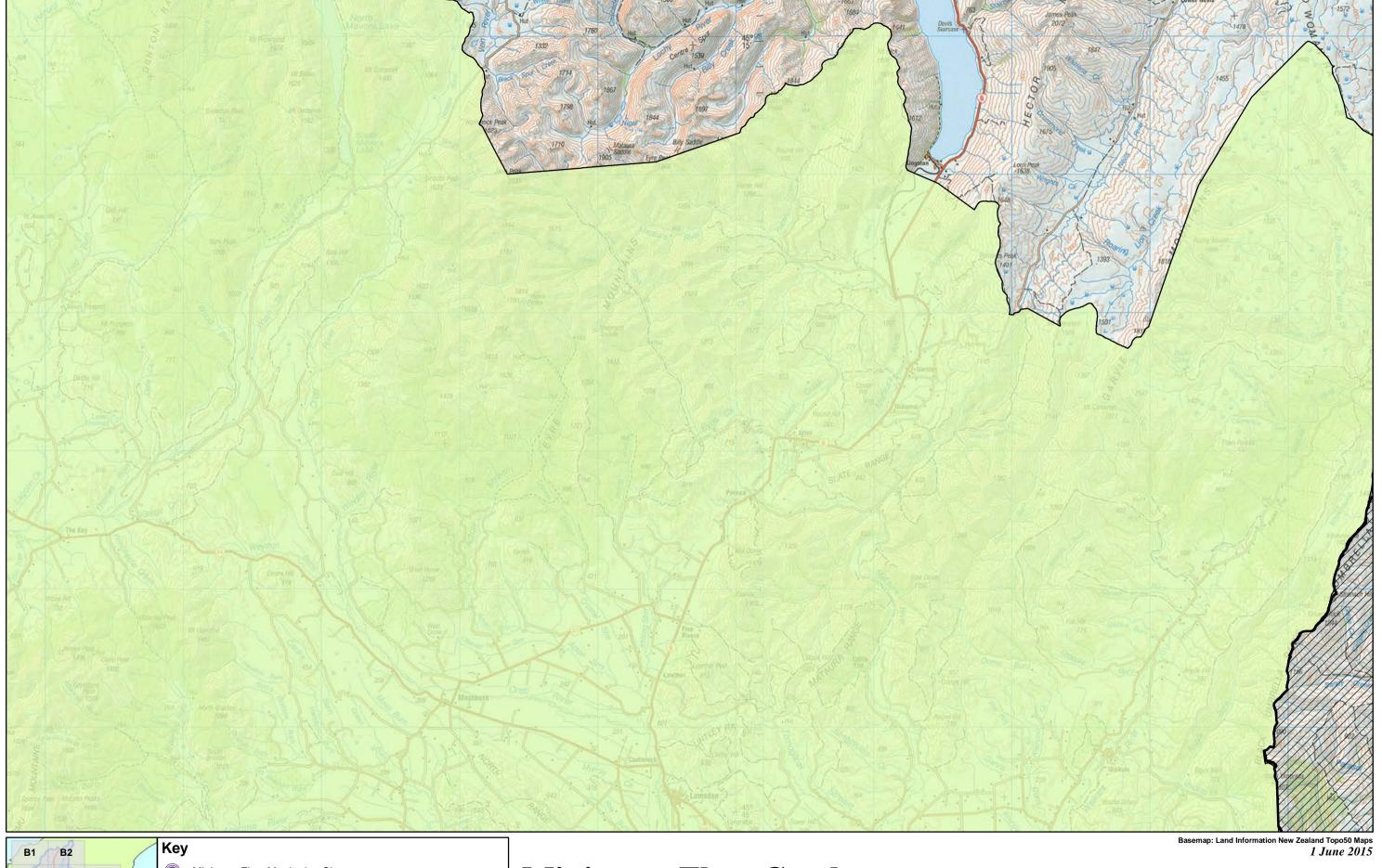
2.5

Kilometres
Sourced from LINZ data, Crown Copyright reserved.

B11

B13 B14





B1 B2
B3 B4 B5
Minimum Flow Monitoring Site
Regional Boundary
Minimum Flow Catchment

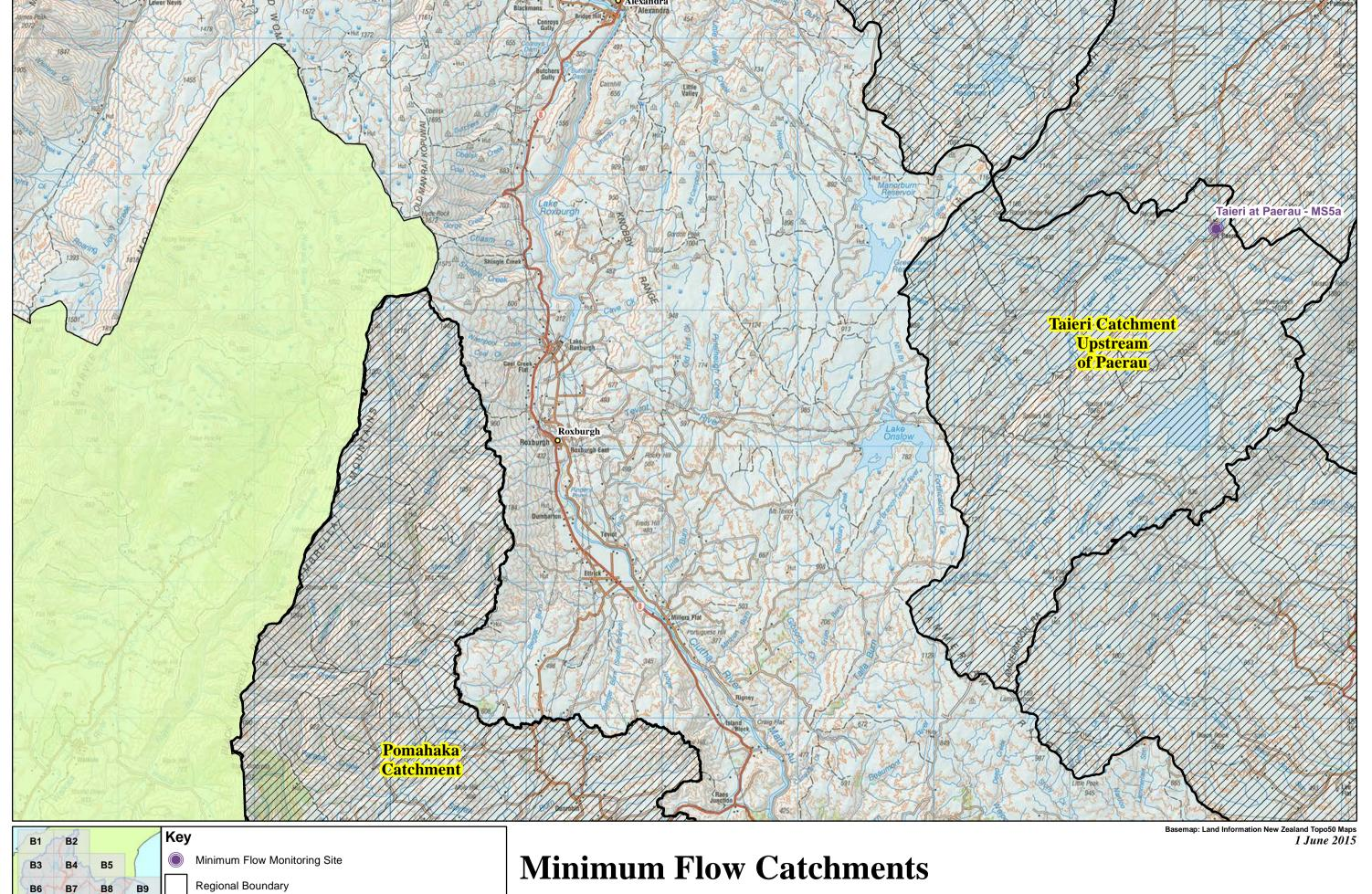
Minimum Flow Catchment

S 2.5 0 5 10

Kilometres
Sourced from LINZ data, Crown Copyright reserved.

Minimum Flow Catchments and Monitoring Sites Map B10



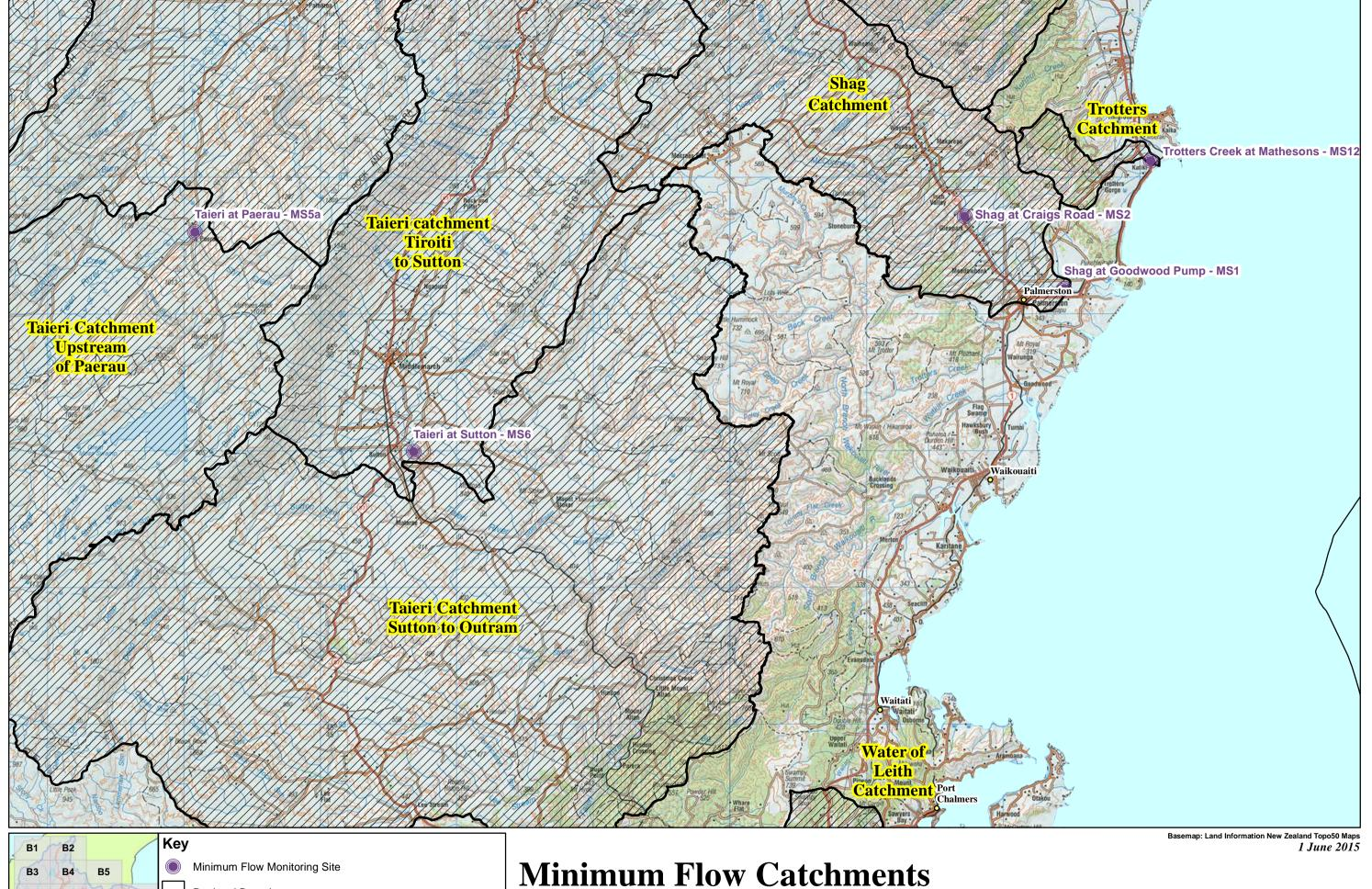


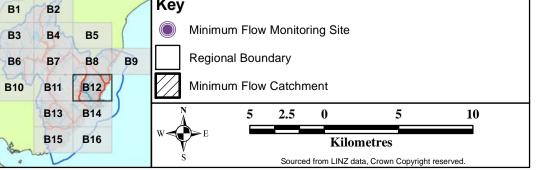
Minimum Flow Catchment

Kilometres
Sourced from LINZ data, Crown Copyright reserved

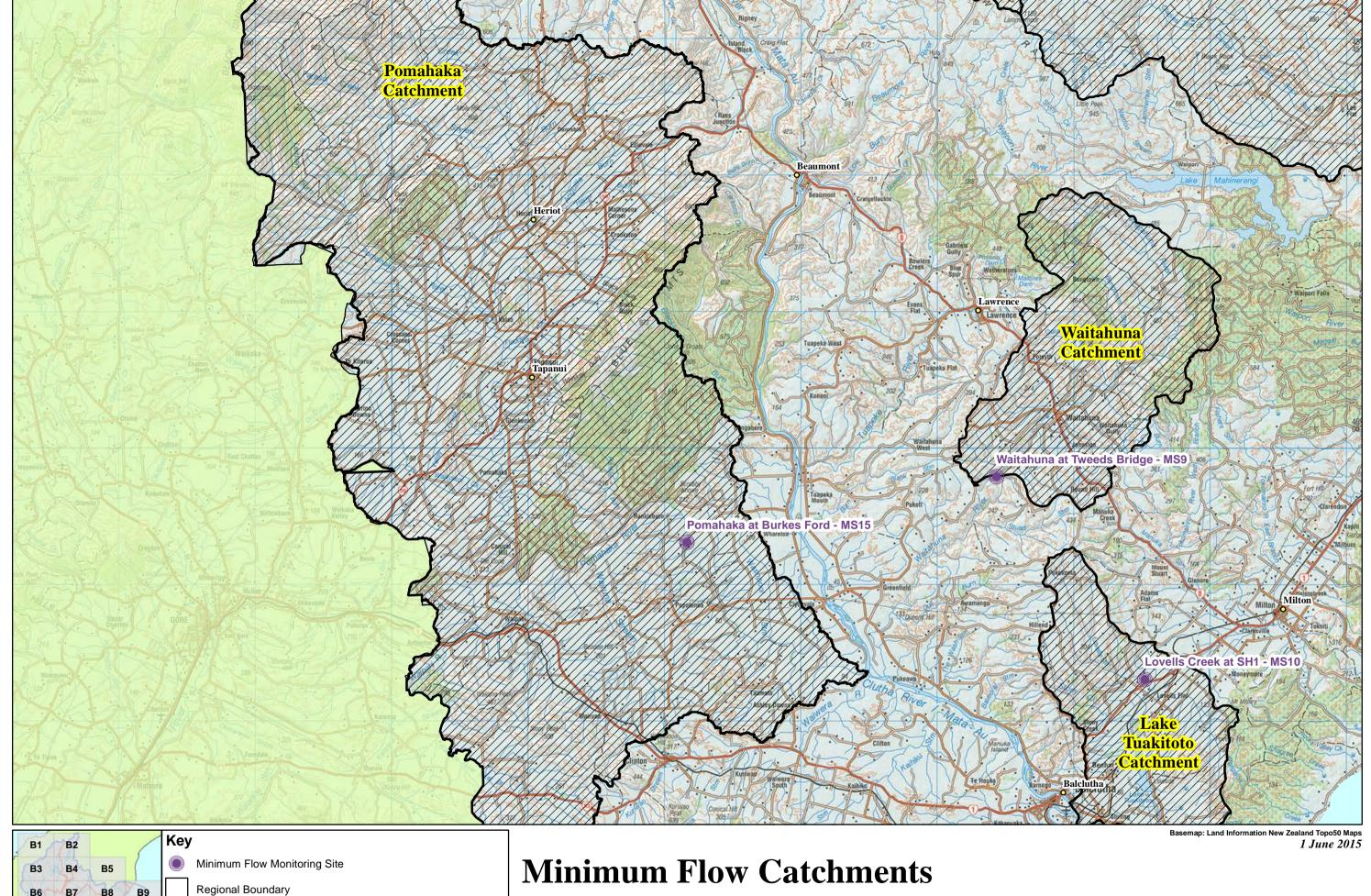
B13 B14 B15 B16











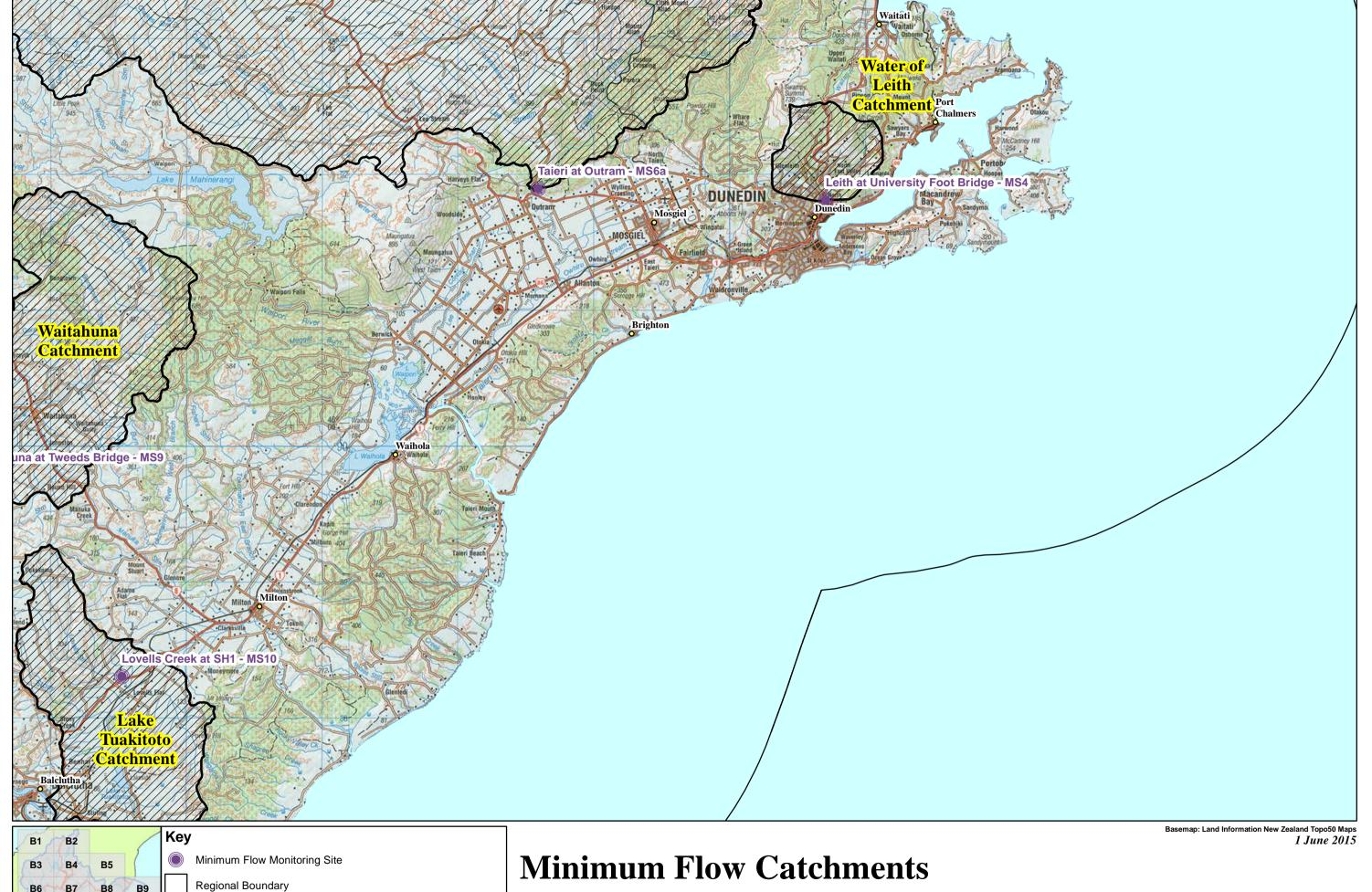
Minimum Flow Catchment

Kilometres
Sourced from LINZ data, Crown Copyright reserved

B11

B13 B14





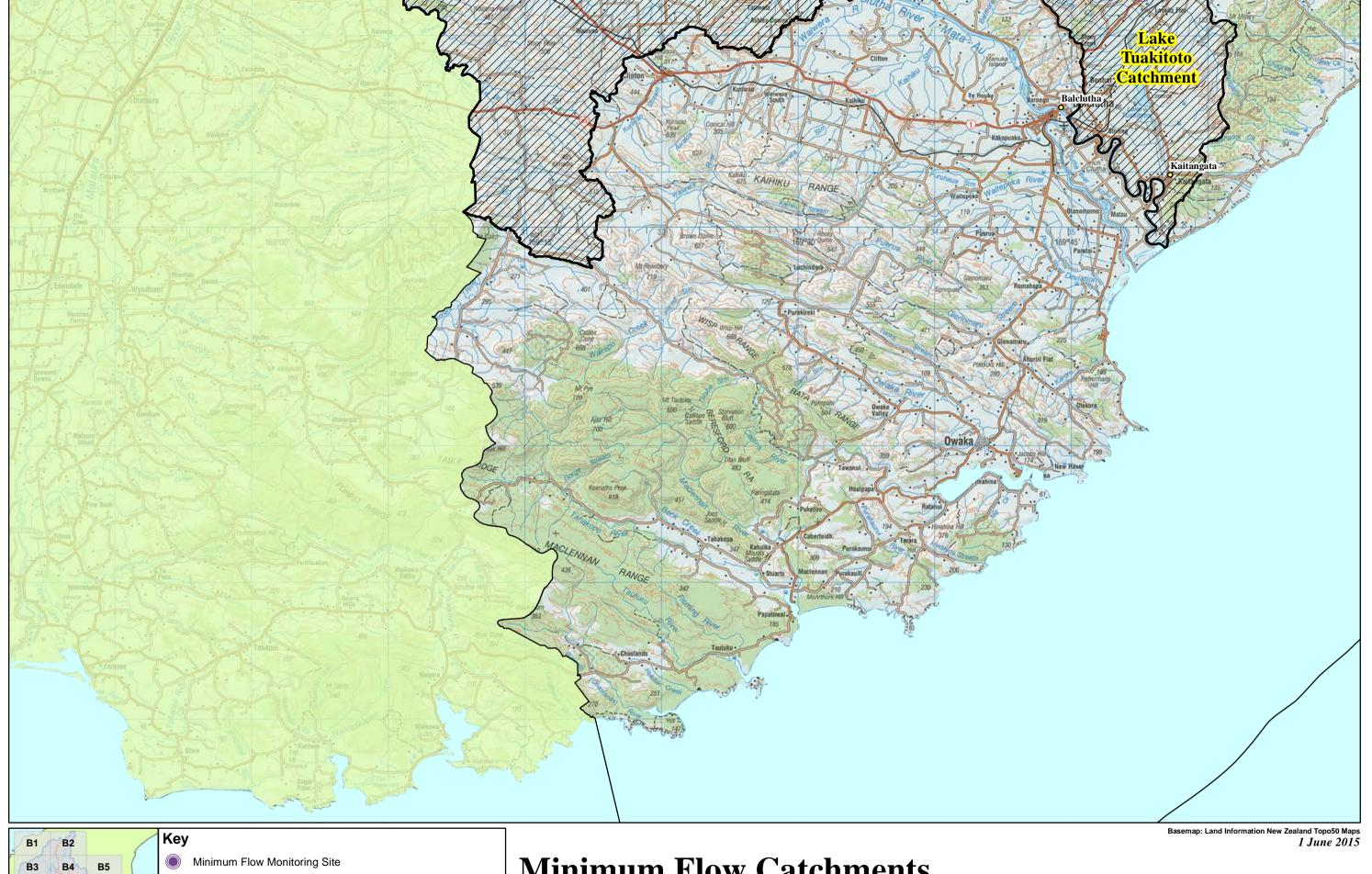
Minimum Flow Catchment

Kilometres
Sourced from LINZ data, Crown Copyright reserved

B11

B13 B14





B1 B2 Key

Minimum Flow Monitoring Site

Regional Boundary

Minimum Flow Catchment

Sourced from LINZ data, Crown Copyright reserved.



